GA2011 – XIV Generative Art Conference

Clice Mazzilli



Topic: Architecture

Author: Clice de Toledo Sanjar Mazzilli University of Sao Paulo, Scholl of Architecture Brazil www.usp.br/fau

References:

[1] Gilles Deleuze, *"Pintura. El concepto de diagrama"*, Cactus,
Buenos Aires, 2007.
[2] Francesco Careri, *"Walkscapes. El andar como práctica estética",*Gustavo Gili, Barcelona,
2009.
[3] Joan Fontcuberta,

Googlegrames. Revista Fisuras. N.14, P 37, Madrid, 2007.

Contact:

clice@usp.br

POETICS OF GENERATIVE CARTOGRAPHY

Abstract:

Poster

This article presents some partial discussions of the research "Image and representation: maps from urban daily life", which deals with the city as a space of experience, enabling critical and poetic reflections to architects and urban planners. In the contemporary metropolis, spaces formed by flows of images, people and information live side by side with places connected to the history, permanence, imaginary and limits. Recognizing its visuality, its conflicts and tensions can lead to sensitive ways of urban interventions. Considering the complexity of the stimuli generated by these environments, as well as the new information and communication technologies, this research aims to discuss the image and the poetics of great metropolis. We are studying the existence of conceptual matrices in the contemporary city in order to unravel the implicit diagrams in its structure. This proposition is based on the Situationists writings about "drift" (derive) and "psychogeography", and on Deleuze's [1] diagram concepts. This first moment involves breaking with the automated look, according to the urban drift procedures - "a technique of the transient passage through varied ambiences" [2]. The possibilities of urban image mapping are investigated from the grouping of photographic images (people, cars, architecture, places, paths, memories, colours, graphisms). The images are deconstructed and reconstructed in order to clarify, at each time, the generative principles as: simultaneousness, superimposition, excess, mobility, permanence. Joan Fontcuberta's [3] work is the reference used for the photograph map construction. These studies took place at Madrid, Spain.

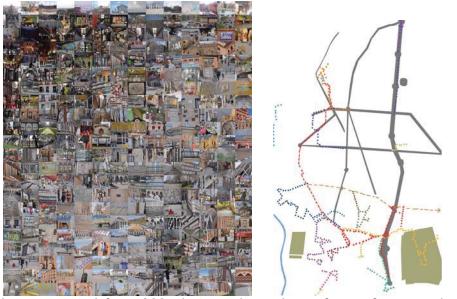


Image created from 900 photographs, using a free software and an image captureted by satellite (Google Maps, district of Madrid). Map of the routes traversed.

Keywords:

urban drift, carthography, poetics, generative, image, diagram

Poetics of Generative Cartography

Prof. Clice T. S. Mazzilli, Arch., PhD. University of São Paulo, School of Architecture, Department of Design, Brazil e-mail: clice@usp.br

Abstract

Contemporary metropolis challenges us to frequent exercises of reflection, discussion and criticism. Spaces formed by flows of images, people and information live side by side with places connected to the history, permanence, imaginary and limits. Considering the complex stimuli generated by these environments as well as the new information and communication technologies the research "Image and representation: maps from urban daily life" aims to discuss the image and the poetics of great metropolis. We believe that recognizing its visuality, its conflicts and tensions can lead to sensitive ways of urban interventions. This paper presents some partial discussions of this research. We are studying the existence of conceptual matrices in the contemporary city in order to unravel the implicit diagrams in its structure. This proposition is based on the Situationists writings about "drift" and "psychogeography" and on Deleuze's diagram concepts. This first moment involves breaking with the automated look, according to the urban drift procedures - "a technique of the transient passage through varied ambiences". The possibilities of urban image mapping are investigated from the grouping of photographic images (people, cars, architecture, places, paths, memories, colours, graphisms). The images are deconstructed and reconstructed in order to clarify, at each time, the generative principles as: simultaneousness, superimposition, excess, mobility, permanence. Joan Fontcuberta's work is the reference used for the photograph map construction.

1. Reading the City

Lynch was one of the first authors to approach the image of the city, introducing the idea of "imageability" and "legibility". He investigated the mental image of American cities from the point of view of its inhabitants, and discussed the importance of perception of physical elements to construct the legibility, that is, the ease with which the parts of urban environment can be recognized and organized into a coherent structure [1]. His study emphasizes formal and visual aspects of the built environment, expressed in concepts of visibility and imageability, that superimpose to legibility. He presents the following elements of urban image as a fruit of overlapping descriptions and images (mental maps) of many individuals: paths, edges, districts, nodes, and landmarks. Further, he notes the change of images constructed by people according to the place and the urban elements. Lynch believes it is possible to create clear and harmonics urban images – a highly imaginable city (apparent,

visible or readable) with an aesthetic domain that simplifies the environment. He also understands the city as a continuity, with numerous distinct but identifiable parts, where the user could easily orient and move himself.

Amos Rapoport [2] considers mental images as specific arrangements that go beyond consciousness, synthesizing abstract or concrete information. They are mental representations of parts of the reality, known through direct or indirect experience, and group environmental characteristics organized according to certain rules. Thus, this image includes the idea of structure or schemas and incorporates a certain type of ideal and functioning of the world. He defines the components of the image as: 1) ideals and preferences, affective ordering of values; 2) knowledge of reality and ordering of its elements; 3) similarity and grouping in terms of structure, properties and components.

With a broader approach, Rapoport makes some criticisms about Lynch's understanding of image saying that his studies are not reflected in the design process of the built environment. Besides eliminating the "meaning" in the image studies, Rapoport points the super valuing of "legibility" in relation to "complexity" of the image. The perception of social and physical aspects of a city converts it into informational flow. Between deprivation and super stimulation there are desired levels of information. These are the components of environmental complexity. The perception through the senses enriches experience. The memory is always a reflection of the perception richness. The cognition purpose is to clarify the means and simplify them, by focusing on some limited parts.

The city is rich of stimuli and the perceptive experiences are desirable. People desire to know the means cognitively, but also perceive its sensorial richness. The complexity is constituted by the game between the cognitive and its overcome. Then, there is no contradiction between legibility and complexity in the urban environment. They not only are not exclusive but complementary: one depends on the cognition and the other depends on the perception. Where there is excess of clarity, there is not any interest; the complexity is in the small scale of clarity. The perception partially depends on the orientation in space and time. Even if people desire guidance capacity, they also want the complexity and richness. An urban place is not considered attractive if it does not offer possibilities of new information and certain hazards of disorientation (thus avoiding full adaptation, homeostasis and total subliminal perception). Therefore, the complexity not only relates the cognition to perception but suggests levels and "steps for change", i.e. challenges that avoid changes [3].

Contemporary studies in the anthropology field introduce new paths for understanding the image of the "supermodern" city. Marc Augé explores the concept of "non-place" – public spaces of rapid movement as airports, bus stations, subway stations, means of transport, or also hotel chains and supermarkets. Diametrically opposed to the idea of identitary place, readable, relational and historic, non-places are ephemeral, provisional, crossing spaces. However, he clarifies that the place and the non-place have transitory polarities: the first is never completely erased and the second is never fully performed – like palimpsests in which re-register without ceasing the scrambled game of identity and relationship. [4]

In "*The Polyphonic City*", Massimo Canevacci [5] makes an essay about his personal experience in São Paulo city, Brazil, enabling new forms of complex societies interpretation. Featuring São Paulo as "patchwork city", he presents a methodology of "give voice to many voices", trying a polyphonic approach to the mult-vocal city. For him, there is no possibility to represent São Paulo objectively. The city shows itself in different facets, that allows one, at any time, a new survey of concepts. To capture the local reality he uses the "drift", characterized as "abandonment to the emotions flow" and defends the attentive look for the signs interpretation.

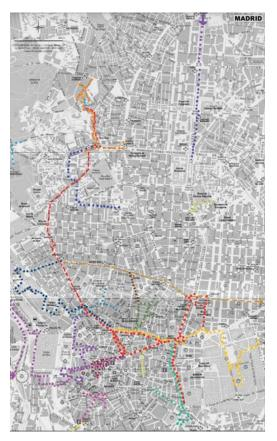
2. Poetics of Drift

The drift (dérive) – "a technique of the transient passage through varied ambiences" [6], created by the Situationists – is characterized by a kind of experimental behavior connected with the urban society condition. The walking aimlessly, the chance, conduct to everyday re-interpretations, to the automated look breakup, leads to an appropriation of urban space by pedestrian. "*The dérive entails playful-constructive behavior and an awareness of psycho-geography effects* (...)" [7,8]. The psycho-geography studied the urban environment, especially the public spaces, through the "drift" and tried to make the map of various affective behaviors on this basic action of walking in the city [9]. The Situationist thought continues current by the critical strength of their ideas, by the announcement of the spectacle-city, the media-city, "whose control of flows is increasingly determined by electronic networks and the urban territory turns into pure virtuality" [10]

2.1 Walking through Madrid

The city was speculated by walking, by drift. Attention and observation were used as opportunities to discover and associate ideas by an unforeseen way. The photograph was the medium used to register this experience. Starting the knowledge of the city by its Centre was a natural impulse (as any visitor). On the other hand, it was necessary to overcome the initial moment of "traveller" in order to achieve the concentration needed for the research work and critical reading.

There was no concern with historic journeys initially, the city was revealing itself naturally. In the exploratory phase, the routes were often fragmented, disconnected. Using the subway, it was common to leave a place and get out on another without knowing the transition between the points. Not all places were photographed. This was a preliminary recognition and had a certain fear. I had a rough idea of the areas that I wished to go: the Centre, the North-South axis of *La Castellana* (crossing several neighborhoods), East and West boundaries. I noted the complexity of the proposed study, once Madrid had extensive approaches possibilities. This phase lasted three weeks. The next step was the preliminary analysis of the first records in order to select the most interesting cases. The first impressions were more sensorial: materials, shapes, colors, textures, rhythms, sensations of amplitude and stricture, monumentality, commanded, many



1. Madrid Map. Routes.

Descrição dos Percursos

- Percurso 1. 07/01: manhă, sem doamentação, à pé ede carro. Proximidades da residência: Calle de Kaluda, Calle de Nomancia, Calle Algandro Rodrigues, Calle de Francos Rodrigues, Calle de La Direxción, Av Del Doctor Federico Folso y Gali, Av de Pablo Iglenas, Av de La Rema Victoria.
- Percurso 2. 02 a 05/01:manhá, tarde en oite. Centro da cidade Gran Via, Nara de España, Nara Callao, Nara Porta del Sol, Calle Preciados, Calle Alcalá, Nara de Obdico, Darco del Prado, Parco Reculteos, Nara Collon, Oldi Serrano.
- Per curs o 3. 06/01. Gran Via, Calle Alcalá, Poerta de Alcalá, Parque del Retiro, Av Menen des
- Percurso 4. 08/01: manhá. Sem documentação: Puerta de Toledo, Ronda de Toledo
- Percurso 5. 10/01: Paseo del Prado / Estacion Atodna / Haza del Emperador Carlos V / Calle de Atocha / Calledel Doctor Drumen / Callede Santa Isabel / Centro de Arte Reina Soña.
- Percurso 6. 12/11: manhá e Tarde neve em Madrid. Entorno o/ de la Rábida, Cidade Universitária,
- Percurso 7. 14/01: Av de La Rena Victoria, d' Call edd General Rodrigo, d' Julián Romes, Paseo deSan Francesco, d' deCourán el Bouro, Av de Filipnas, d'Cea Bermodes / Tatros del Canal. Ya parte Barin del Miar, d' de Ginzo de Lima / Calle 30 (M30) / Av dela Illutración, Pasco de La Vaguada, Teatro de Madud.
- Vaguada, Tauto de Nadnić.
 Percurso 8, 16/01, 1100 a 12/00h: trajito a pé: Estación Chamartin, Calle del Padre Francisco Pallau, Cuatro Torres Buances Area (CTSA), Pasce de la Castellana, Maza Catilla, Editico Realia / Caji Madrid / INE / Maza de Cuaco (marto) / Gran Via, Plaza de España, Calle de Perraz, Callede Esaliae, Juna de On ente, Taetor Real, Calle de Leganto, Calle de Vegraz, Plaza de La Maza de Catella de San Nicolas, Calle Mayor, Catedral de La Minudena, Muralla inlamacia de Madrid, Cuesta de la Vega, Cuesta de Ramon, Jardines Dd Emir Mohamed I, Calle de Segoria, Contamilia de San Andre, Calle Dd Alamillo, Calle de Afínnov VI, Calle de La Moreria, Plaza de Alamillo, Calle de Segoria, Ronda Segoria, Catedral de La Almodena, Calle Baille, Falicio Real.
- Percurso 9. 16/01, 11:00 a 17:00h, trajeto a pé Puerta de Toledo, Calle de Toledo, La Latina, Piam de La Cènada, Calle San Millan, Piam Cascorro, Calle Ribera de Curtidores, Calle Ruda, Piam Puerta de Moros, Fiama Gan Andrez, Contamilha deSan Andrez.
- Percurso 10. 21/01. Plaza Puetta del Sol, Calle Mayor, Calle Cava de San Miguel, Calle del Sacramento, Plaza Mayor, Mercado.
- Percurso 11. 06/02: (Anibus). Calle Alberto Aguillera, Calle de Génova, Calle de Goya, Calle Alcalá, (a pé) Maza de Manuel Bezerra, Maza de Tercos / (metro) Calle de O'Donn di / Torrespaña
- Percurso 12. 07/02. Haza de Chueca, Calle de Gravina, Calle Hortaleza, Calle de la Farmácia, Calle Funcarral, Gran Via
- Percurso 13. 11/02: Flara de España Calle de los Reys, Calle Del Per, Calle San Bernardo, Noviciados
- Percurso 14. 19/02: Paseo de La Catellana, Nuevos Ministérios, Estádio Santiago Bernabéu, Torre Picaso, BEVA / Paseo de la Chopera-Matadero
- Percurso 15. 24/02 Manhá: Puerta de Angel, Pareo de Estremádura, Mercado Tirso de Molina, Calle de La Ribera dd Manamarez, Glorietta de San Antonio de La Forida, Calle de Anicoto Marinas, Glorieta de San Vicente, Principe No, Paseo da Horida, Paseo La Wrgem de Puerto, Campo del Moro, Parque de Atemas, Calle de Sagovia, Calle de Juan Duquo, Calle de Manamarez, Cuesta de Javaquínd, Jardines de las Vistilias, Ram de Grabrid Miró, Calle de La Moreia, Calle de Bulen, Calle Mayor, Calle de Aroli, Calle de Samonto, Marcedo de Sam Miguel, Plaza Mayor, Calle de Portaz, Calle de San Cristóbal, Calle Mayor, Plaza Puerta de Sol
- Percurso 16. 26/02: Centro / Templo de Debot / Gran Via / Mara Callao
- Porcurso 17. 27/02: Bilbao, Calle de Fuencarral, Museo de História (fechado)



Traçado hipotético das muralhas islâmica e cristiana sobre o mapa atual de ruas. Fotografia Instituto de Estadística de la Comunidad de Madrid

2. Hypothetical Islamic and Christian Wall

times, the look. As well as formal and structural: serial vision, the main paths, buildings and striking elements, the squares, urban equipment, boundaries, neighborhoods. The meanings was also incorporated: the old town, the baroque city, industrial and post-industrial city, cultural city; the power of capital (trade, advertising,

tourism), workflows, history, leisure, fun, live meeting, including, art, culture, society. I felt the need to return to some places, and complete some paths. The initially imagined homogeneity was undoing itself and the singularities were revealed. Little by little, breaking with the automated look, I experimented the daily life and the unusual. This step lasted one month and enabled me to have a clearer idea about cases of interest: the area between the *Rio Manzanares* and *Calle de Toledo*, taking as the axis to *Calle de Segovia*, because that represent the city generator principle and also by *the recent reintegration project of Rio Manzanares at the city. 2. Paseo* de La Castellana – because it represents the transition from the historic city to the hypermodern town.

2.2 Generative Cartography


Whole systematization and data analysis was developed in Brazil. Several joints of photographs, maps and mosaics were tested to discover the creative research sense. Finally, I reached the proposition of conceptual matrices in the city in order to unveil the implicit diagrams in its rhizomatic structure.

I sought to deconstruct and reconstruct the image to make clearer the array generator: groupings by colors and textures, people, graphics were some tests. I intend to perform work on video so that I can add sound and moving images. I believe the studies about Deleuze's [11] diagram concept will enable advances at theoretical formulations and practices, to fetch graphical synthesis representing the embryo of new ideas of city. What I present in this article, therefore, is a partial result of what I desire developing. On the other hand, the photograph synthesis exposed is not restricted to the two reported regions of Madrid, being this one choice for other trials in video. This work is only a part of a larger study to be developed in São Paulo city.

Following are exposed some tests using a freeware photo mosaic programme. They were constructed under a Madrid's cartographic base, from Google Maps, and with 900 photographic images taken from that city in the beginning of 2010. This technique is referenced to the Joan Fontcuberta work, presented in the magazine "Fisuras" belonging to "Googlegrames" series which "are made by using a freeware computer programme of photomosaic connected on line to a searcher in Internet, using as search base, words related to the topic of photography" [12].

Acknowledgments

This pilot study took place at Madrid, Spain, in Visiting Professor Program, held at the Universidad Politecnica de Madrid, granted by Fundación Carolina.



3. General cartography. Image created from database of 900 photographs, using a freeware computer programme and image captured by satellite (Google Maps, district of Madrid).



4. Sign cartography



5. People cartography

References

[1] Kevin Lynch, "A imagem da cidade", Martins Fontes, São Paulo: 1997.

[2] Amos Rapoport, "*Aspectos humanos de la forma urbana*", Gustavo Gili, Barcelona, 1978.

[3] A. Rapoport and Kantor, "*Aspectos humanos de la forma urbana*", Gustavo Gili, Barcelona, 1978, p.195.

[4] Marc Augé. "*Não Lugares. Introdução a uma antropologia da supermodernidade*". Papirus, Campinas, 2005.

[5] Massimo Canevacci, "*A cidade polifônica: ensaio sobre a antropologia da comunicação urbana*", Studio Nobel, São Paulo, 2004.

[6] Francesco Careri, "*Walkscapes. El andar como práctica estética*", Gustavo Gili, Barcelona, 2009.

[7] Guy Debord, "A sociedade do espetáculo", Contraponto, Rio de Janeiro, 1997.

[8] G. Debord apud Francesco Careri, "*Walkscapes. El andar como práctica estética*", p.95, Gustavo Gili, Barcelona, 2009.

[9] Paola Berenstein Jacques, "*Apologia da deriva, escritos situacionistas sobre a cidade*", p.22, Casa da Palavra, Rio de Janeiro, 2003.

[10] Andrade apud, P. B. Jacques, "*Apologia da deriva, escritos situacionistas sobre a cidade*", p.11, Casa da Palavra, Rio de Janeiro, 2003.

[11] Gilles Deleuze, "Pintura. El concepto de diagrama", Cactus, Buenos Aires, 2007.

[12] Joan Fontcuberta, "Googlegrames", Revista Fisuras. N.14, P 37, Madrid, 2007.